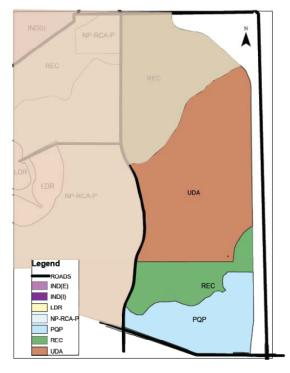
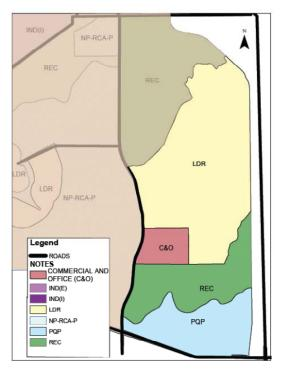
## GENERAL PLAN LAND USE PLAN AMENDMENT EXHIBIT MATHER SOUTH COMMUNITY MASTER PLAN

Sacramento County June 2013





#4


EXISTING GENERAL PLAN LAND USE DIAGRAM

PROPOSED GENERAL PLAN LAND USE DIAGRAM

TABULAR REPRESENATION OF GENERAL PLAN AMENDMENT REQUEST				
Existing General Plan Land Use Diagram (2013 Amendment)	Acres	Proposed General Plan Land Use Diagram	Acres	
Urban Development Area	526	Low Density Residential	478	
Recreation	199	Commercial and Office	69	
Public / Quasi Public	160	Recreation	178	
		Public / Quasi Public	160	
TOTALS	885	TOTALS	885	

12

## SPECIFIC PLAN LAND USE DIAGRAM MATHER SOUTH COMMUNITY MASTER PLAN Sacramento County June 2013





Existing Specific Plan Land Use Diagram

Proposed Specific Plan Land Use Diagram

TABULAR REPRESENATION OF SPECIFIC PLAN AMENDMENT REQUEST				
Base Mather Field Specific Plan Designations (2013 Amendment)	Acres	Requested Mather Field Specific Plan Designations	Acres	
Urban Development Area	547	Master Plan Community	885	
Recreation	178			
Public Quasi Public	160			
TOTALS	885	TOTALS	885	

## **Project Components**

A Specific Plan amendment prepared as the Mather South Community Master Plan, consistent with Sections 65450 through 65457 of the California Government Code, The Specific Plan